REQUEST FOR COUNCIL ACTION



CITY COUNCIL MEETING DATE:

AUGUST 5, 2013

TITLE:

REQUEST FOR QUALIFICATIONS FOR DEVELOPMENT OF THE THIRD STREET AND BROADWAY PARKING STRUCTURE - 201 W. THIRD STREET

201 W. THIRD STREET	
j	
	•
Cilia / June	
YAT CITY MANAGER	
v	

As Recommended
As Amended
Ordinance on 1 st Reading
Ordinance on 2 nd Reading
Implementing Resolution
Set Public Hearing For

CONTINUED TO	

FILE NUMBER

RECOMMENDED ACTION

Authorize the Community Development Agency to release a Request for Qualifications inviting qualified developers to submit Statements of Qualifications to develop an innovative, high quality project at the Third Street and Broadway parking structure site, designed to complement and enhance the unique characteristics of Downtown Santa Ana.

DEVELOPMENT AND TRANSPORTATION COMMITTEE REVIEW

The Development and Transportation Committee reviewed this matter at its meeting on June 4, 2013. The Committee suggested that the City solicit a broad array of concepts for this property, though it noted that certain uses, such as a hotel, could be desirable. The Committee has reviewed the RFQ and recommends that the City Council authorize staff to circulate it to interested parties.

DISCUSSION

The Third Street and Broadway parking structure is centrally located in Downtown Santa Ana, which is situated in the heart of Orange County (Exhibit 1). Downtown is a unique and vibrant area characterized by a mix of retail, restaurants, entertainment venues, artist lofts, and other uses catering to a broad customer base. Given the site's development potential and that the parking structure's design is now functionally obsolete, the property is being considered for redevelopment. The subject Request for Qualifications (RFQ) envisions replacing the parking structure with an innovative high quality project that reconnects Third and Fourth Streets, activates the ground floor space, incorporates public areas and art, and replaces the existing 440 parking spaces along with providing adequate parking for the new development. Potential uses for this site include: retail, restaurant, residential, hotel and/or office/commercial use. The RFQ is

RFQ 3rd and Broadway Parking Structure August 5, 2013 Page 2

designed to encourage creativity by developers in proposing the optimum development scenario best suited to the Downtown and reflective of the needs of the community.

The Third Street and Broadway parking structure was constructed in 1982 on a 62,243 square foot lot. The building area is approximately 146,055 square feet and consists of three levels that service both daily and monthly parking. The structure has reached a point of functional obsolescence due to its lack of vehicle and pedestrian mobility between Third and Fourth Streets, and lack of street level activity along its outer edges. Additionally, there are several items in need of repair or resolution including structural shoring, poor circulation, drainage issues, and obsolete parking equipment. Based on an initial evaluation conducted by City engineers, it is estimated that it would cost the City approximately \$8.6 million to perform the necessary electrical, mechanical, drainage, and structural improvements along with parking control upgrades installation of security upgrades and wayfinding just to bring the parking structure to a baseline level of service.

At the City Council Development (Land Use) and Transportation Committee meeting, staff presented the options of either making the estimated \$8.6 million of repairs to the parking structure necessary to bring it to the baseline standard, or demolishing the structure and developing a project that includes replacement parking. The Committee members and staff agreed that the long-term benefits associated with demolition and redevelopment is the preferred option. The Committee members also concurred with staff that the development would need to incorporate adequate parking to replace the existing 440 spaces as well as any additional capacity necessary to support any new uses generated by the project. However, it was agreed that shared (reduced) parking could be considered if justified by a parking study.

The recommended action authorizes the release of an RFQ for the development of the Third Street and Broadway parking structure site (Exhibit 2). The process will involve two steps: this issuance of the RFQ to identify qualified developers followed by the issuance of a Request for Proposals (RFP) to a short list of the top RFQ respondents. This process is designed to limit the initial costs and time burden on respondents in order to attract the interest and participation of the highest number of qualified developers as possible. The shortlisted developers would then be requested to submit full proposals to the City for an evaluation and selection process. This approach will ensure that the City and development community can most efficiently deliver the optimum development scenario for the site.

Based on the anticipated schedule, qualifications will be due September 9, 2013, with the review process commencing immediately. Following the review of qualifications, recommendations will be made by staff and the Committee to the City Council regarding top candidates to invite to participate in submitting a full proposal. It is anticipated this list of top candidates will be brought to the Council for its consideration at its November 4, 2013 meeting. Depending upon the number of qualification packages received, the time frame may be adjusted. Attached is the RFQ distribution list which includes entities who have expressed interest in development in the City over the years, in addition to other organizations that can assist in outreach to their members (Exhibit 3). The RFQ will also be posted on the City's website. It is anticipated that the RFQ will be issued on August 6, 2013, subject to City Council approval.

RFQ 3rd and Broadway Parking Structure August 5, 2013 Page 3

FISCAL IMPACT

There is no fiscal impact associated with this action.

Guttleb

Sandra D. Gottlieb

Acting Executive Director

Community Development Agency

Jay Trevino

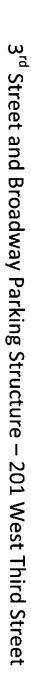
Executive Director


Planning and Building Agency

SDG/GPL/kg


Exhibit:

- 1. Map
- 2. Request for Qualifications
- 3. Distribution List






19H-5



Request for Qualifications



Third Street and Broadway
Parking Structure



TABLE OF CONTENT

Introduction	1
Santa Ana and its Downtown	1
Opportunity Site – 3 rd and Broadway Parking Structure	7
Project Objectives	8
Mandatory Pre-Submittal Conference	9
Submittal Requirements	10
Submission Procedures	13
Selection Process	14
Selection Criteria	14
Tentative Timeline	15
Disclaimers	15
Exhibits	16

INTRODUCTION

The City of Santa Ana (the "City") invites responses to this Request for Qualifications (RFQ) by qualified developers to build a high quality mixed-use development designed to complement and enhance Downtown Santa Ana. The site is located at 3rd Street and Broadway in the heart of the City's downtown. The site is currently improved with a 440 space City-owned parking structure that is functionally obsolete and has several physical limitations. The purpose of this RFQ is to offer the opportunity for qualified developers to present a creative mixed-use project which may include, but not limited to: retail, office, hotel, and/or residential use with the understanding that the development must include 440 replacement parking spaces in addition to the parking requirements associated with the proposed development unless a parking study supports a reduced parking scenario. The site is located within the boundaries of the Transit Zoning Code.

Recognizing that the downtown is essentially built-out and a development opportunity of this importance and magnitude (1.43 acre site near the center of downtown) will not likely be available in the foreseeable future, the City is determined to find a suitable mixed-use project which is innovatively designed and will complement other developments and historic buildings in the downtown. The project must also comply with the recently adopted development standards outlined in the Transit Zoning Code.

The City envisions a two-step process for selecting a qualified developer to redevelop the 3rd Street and Broadway parking structure site. The first step involves issuance of an RFQ to identify a group of qualified developers and the second step involves the issuance of an RFP to a short list of the top respondents to the RFQ. This process will ensure that the City and development community can deliver the best project for the property.

SANTA ANA AND ITS DOWNTOWN


Founded in 1869, Santa Ana is located between two major freeways in central Orange County and shares its boundaries with the cities of Orange, Tustin, Costa Mesa, Fountain Valley and Garden Grove. It serves as the county seat of Orange County, and is home to many federal, state and county facilities, including the Ronald Reagan Federal Courthouse. A diverse population of over 350,000 call Santa Ana home. Residents and businesses alike are attracted to the City's distinctive housing choices along with Santa Ana's abundance of entertainment and shopping venues throughout, such as the notable Discovery Science Center, Bowers Museum and MainPlace shopping mall.

DOWNTOWN

Santa Ana's downtown has a district listed in the National Register of Historic Places. This area is roughly bounded by Civic Center Drive, First Street, Ross Street, and Spurgeon Street. In recent years, the downtown area has undergone several changes which have resulted in

competing parking needs. Today, this historic city serves as Orange County's downtown rich with a mix of shops, artist enclaves, restaurants, entertainment venues and loft housing. In addition to the changing uses, the hours of operation for the downtown span over a wider period of the day, from coffee shops which open early to retail businesses that are opened during the day to restaurant and entertainment venues that are open into the evening hours. The increased activity requires preserving the current level of parking availability to accommodate all the surrounding uses.

For over three decades, the City of Santa Ana, private investors, business owners, various organizations, and community residents have worked together to revitalize and promote urban renewal in the downtown area while maintaining the historic and cultural traditions of the area. Santa Ana's downtown area is becoming widely known as a dynamic urban center acclaimed for the arts, theaters, galleries, and restaurants in the Artists Village, live/work housing accommodations, and shopping along 4th Street. The downtown area also boasts numerous art deco style historical buildings that are listed in the National Register of Historic Places.



TRANSIT ZONING CODE

In 2010, the City adopted Specific Development 84 (Transit Zoning Code), a comprehensive land use plan that incorporates approximately 450 acres extending from Grand Avenue to the City's downtown core. The completed document can be viewed in its entirety at: http://www.ci.santa-ana.org/pba/planning/Transit Zoning Code.asp.

The Transit Zoning Code envisions the Santa Ana Regional Transportation Center as an important transit center between Los Angeles and San Diego, offering Amtrak and Metrolink service connecting to local light rail and bus service, all supported by housing, office, and focused commercial development.

The Transit Zoning Code (TZC) is designed to provide the zoning necessary to support the long-term development of a successful transit program, as well as several properties owned by the City and Successor Agency of the former Redevelopment Agency (Agency). The TZC provides new zoning for properties contained within its boundary, while at the same time it preserves the existing Light Industrial (M1) and Heavy Industrial (M2) zones through new Industrial Overlay Zones.

The Transit Zoning Code encourages the development of transit-oriented development containing a mix of residential, commercial, and professional uses to achieve the City's and the region's goals of establishing housing adjacent to transit. The Transit Zoning Code area is primed for increased growth given its proximity to major transit systems and its adjacency to existing residential communities, creating amenity-enriched connections between the government center and rail station, and improving area-wide walkability.

FIXED GUIDEWAY PROJECT

The cities of Santa Ana and Garden Grove in cooperation with the Orange County Transportation Authority (OCTA) are proposing to build a fixed guideway/streetcar transportation system between the Santa Ana Regional Transportation Center (SARTC) and a new transportation center in Garden Grove. The system would provide transit services for commuters travelling from the train station to employment and activity centers in the heart of Orange County and for residents and visitors alike travelling to destinations throughout the area.

The proposed streetcar would service the Santa Ana's historic downtown area. One of the proposed routes for the fixed guideway/streetcar transportation system would travel eastbound on 4th Street from Ross Street to Mortimer and westbound on Santa Ana Boulevard providing an alternate mode of transportation in and out of the downtown and Civic Center area. This proposed route would be located one block north of the 3rd and Broadway parking structure and could also potentially decrease the on-street parking supply. The alternate route would operate primarily along Santa Ana Boulevard and the Pacific Electric Right-of-Way (PEROW.) In the downtown/Civic Center area, it would operate westbound only on Civic Center Drive between Bush and Flower and eastbound only on Fifth Street between Ross and Minter. It would provide easy access to both the Civic Center and Downtown Santa Ana. A decision has yet to be made regarding the route selection for the Fixed Guideway. More information regarding the Fixed Guideway and Santa Ana's Transit Vision can be located at http://santaanatransitvision.com.

SANTA ANA REGIONAL TRANSPORTATION CENTER

The Santa Ana Regional Transportation Center (SARTC) serves more than 500,000 rail trips each year and is one of the busiest train stations along the Los Angeles — San Diego rail line. The center is located within the Transit Zoning Code area and anchors one of the major gateways into the downtown area. It was established in September 1985 to provide a strategically located staging area for land transportation services in Southern California. It was erected on



the site of a former Santa Fe Railway depot that was constructed in 1939 and closed in 1982. When it opened on September 7, 1985, it was the largest new rail station built in the United States since the early 1950s. Today it is utilized by Amtrak's Pacific Surfliner, Metrolink's Orange County Line and Inland Empire-Orange County Line trains. It also serves as a Greyhound station and a hub for the Orange County Transportation Authority bus system.

The existing train station is marked by a beautiful building with historic inspirations. However, the building isn't able to effectively serve the higher level of demand expected in the future. Across from the existing site on the east side of the tracks is county-owned land offering the possibility to expand the station and its services, with the objective to blend existing and new uses as part of the SARTC Master Plan.

The SARTC Master Plan improves access to the station, updates the station's facilities, and creates convenient linkages among Metrolink and Amtrak rail services, buses, and the proposed streetcar. It also improves access for cars, pedestrians, bicyclists, and creatively incorporates the planned Santa Ana Boulevard grade separation into a multi-modal corridor.


For more information regarding the SARTC Master Plan please visit http://santaanatransitvision.com/SARTC_master_plan.

STATION DISTRICT

Adjacent to the Downtown, is a 94-acre area designated as the "Station District." On June 7, 2010 after an extensive public outreach process, the City Council/former Community Redevelopment Agency



approved several actions to facilitate the development of an affordable housing project, located in the Station District, which would enhance the Lacy Neighborhood and support the transit vision for the area. Related California/Griffin Realty Corporation (Santa Ana Station District, LLC) was the master developer and responsible for the rental homes, while City Ventures is the developer of the for-sale housing component. The project includes 114 rental units in apartment and townhome building types; all but two (manager units) will be available to persons at or below 50% of the adjusted median income (AMI). The for-sale component includes 24 units; five of the units will be designated for moderate income households. Both the rental and for-sale units are located on a total of approximately six acres of land.



year with a waiting list already underway.

The rental homes called Triada at the Station District located mainly in the area of Santa Ana Boulevard and Lacy Street, a few blocks east of the downtown area includes 74 podium apartment units (including retail and child care components), twenty-five construction units and approximately rehabilitated 10 structures containing 15 units. A grand opening was recently held and all units have been leased. The 24 unit for-sale project is anticipated to commence construction later this

ARTISTS VILLAGE LOFTS

The Artists Village Lofts encompasses three blocks within the heart of the downtown area and consists of 86 live-work studios in three phases: Main Street Studios, East Village Studios and Santa Ana Lofts. Although, both the Main Street Studios and East Village Studios are located east of Main Street, they are still in close proximity and walking distance to the 3rd and Broadway parking structure. The Santa Ana Lofts which were completed in 2011 are located at the southeast corner of 3rd Street and Sycamore Street directly across the street from the 3rd

and **Broadway** parking structure. The overall design concept for this development involved live/work units configured two-story townhomes on the first and second levels and single floor "flat" units on the third level. units range approximately 1,500 to 2,800



square feet. Each of the phases incorporated distinctly have different exterior elevations. Although, the skeletal make-up of the project blocks incorporated has common floor layouts, the exterior materials and finishes have different exteriors. The Main Street Studios provide an art deco type design continuing the established design of Old City Hall. The East Village Studios reflect a simple modern design relative to the buildings in the immediate area. The Sycamore Street Lofts embody a "brownstone" design reflective of the Downtown Historic District.

SANTIAGO STREET LOFTS

The award-winning Santiago Street Lofts project was completed with the final phase in 2010, consisting of 108 loft-style units that allow residents to both live and work in the same space, and are conveniently located across the street from the Santa Ana Regional Transportation Center. Constructed by Lennar Homes through a public/private partnership with the former Redevelopment Agency, this for-sale project incorporates outstanding architectural design and artwork. The units range in size from 1,554 square feet with 1.5 baths to 2,292 square feet and 2.5 baths.



OPPORTUNITY SITE - 3rd and Broadway Parking Structure [201 West 3rd Street]

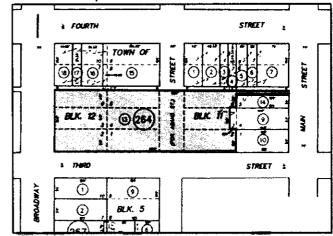
The Site

The site is a 62,243 square foot (approximately 1.43 acres) rectangular parcel on the North side of 3rd Street between Broadway and Main Street.

Location

Located on the Northeast corner of Broadway and 3rd Street.

Current Uses The site is currently occupied by a 146,055 square foot (3level) parking structure containing 440 parking spaces. The structure services both transient and monthly Monthly parking parking. passes are sold on a first



come first serve basis with a maximum of 300 passes sold a month.

The City has a long term lease agreement with the California State University, Fullerton Foundation for 30 parking spaces.

- Term: Effective January 1, 1999 January 1, 2029 with option to extend.
 - (Concurrent with term of Lease Agreement between the Foundation and the City for lease of the building, commonly known as "Grand Central Building")
- Restricts the use of 30 parking spaces on the first floor between the hours of 8:00 p.m. and 12:00 a.m. every day during the term of the agreement.
- Cost of monthly parking passes will remain \$40 during the term of the agreement.
- On-site security must be provided between the hours of 7:00 a.m. and 12:00 a.m.

In addition, there is a verbal agreement to accommodate juror parking for the Ronald Reagan Federal Courthouse.

All other monthly parking accommodations are on a first come first serve basis.

After the site was constructed, a catwalk and bridges on both the east and west side were constructed providing property owners to the north direct pedestrian access into the parking structure. Should the catwalk be removed, coordination with adjacent property owners will be necessary.

Zoning/GP

Downtown (DT) Zone

The property is located within Specific Development 84 commonly known as the Transit Zoning Code, specifically within the downtown (DT) subzone. This zone is applied to the historical shopping district of Santa Ana, a vital pedestrian oriented area that is defined by multi-story urban building types accommodating a mixture of retail, office, light service, and residential uses. The permitted uses and standards in this zone are intended to reinforce this form and character while allowing for new context-sensitive infill development. The Transit Zoning Code is form-based code meaning that the development standards vary based on the building type proposed. The complete Transit Zoning document including permitted uses and development standards is available online at: http://www.santa-ana.org/pba/planning/Transit Zoning Code.asp. The General Plan land use designation for the property is District Center (DC) additional available http://www.ci.santainformation is at ana.ca.us/generalplan/documents/LandUse.pdf

Land Uses

Surrounding Surrounding land uses include a mix of office, retail and restaurant uses to the North, South, East and West.

Ownership History

The property is currently debt free and fully owned by the City of Santa Ana. The 3-level parking structure was constructed in 1982. Minor repairs and improvements have been made including:

- 1989 Repair damaged wall
- o 1994 Wrought iron fence added between parking structure and existing building
- 2004 "Artists Village Parking" sign added 2009 - Meter upgrade

Additional Information: A presentation was given to the City Council Committee on Development and Transportation on June 4, 2013. The presentation can be located at http://www.ci.santa-ana.ca.us/cda/.

PROJECT OBJECTIVES

In order to inspire creativity and imagination, this RFQ intentionally does not identify the specific uses or building type that the City would like developed at this site. However, to convey the City's goals and expectations for the development of the site, without being overly prescriptive on design and exact use, the following project objectives and potential uses should be considered:

- 1. The 440 existing parking spaces must be replaced. However, the City will consider innovative parking strategies that provide for shared use between the public parking and the parking required for the mixed-use development if they are supported by a professionally prepared parking study.
- 2. Any proposed development must present a creative solution to achieving connectivity and pedestrian activity and flow between 3rd Street and 4th Street.
- 3. The development must exemplify exceptional architecture and sustainable design and construction, generate street-level activity, and provide visual interest.
- 4. Potential uses identified by the Council Committee include:
 - a. Retail
 - b. Restaurant
 - c. Residential
 - d. Hotel
 - e. Office/Commercial uses
- 5. The ground floor muse be activated with uses such as retail, office, and hotel and/or residential.
- 6. The development must meet the concepts and standards identified in the Transit Zoning Code.
- 7. The proposed development should present creative incorporation of public art/public space(s).
- 8. The City is open to considering a variety of conveyance structures such as a sale of the fee interest in the land, an installment sale, and a long-term ground lease. The RFQ response should identify the type of conveyance anticipated to be proposed by the respondent.

MANDATORY PRE-SUBMITTAL CONFERENCE

All developers must attend a mandatory presubmission conference. The conference is follows: scheduled as

Date:

August 19, 2013

Time:

09:00AM City Hall

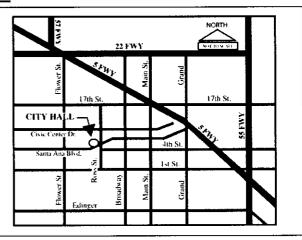
Location:

20 Civic Center Plaza

2nd Floor Large Conference

Room 229

Santa Ana. CA 92701



Parking is available in front of City Hall and in the parking structure on Civic Center Plaza Dr. between the County Courthouse and City of Santa Ana Library. Visit the website for more parking information at http://www.santa-ana.org/documents/CivicCenterTempDirectory.pdf

To confirm attendance respondents may call Ms. Leticia Lopez at (714) 647-6974 or e-mail at llopez5@santa-ana.org referencing 3rd and Broadway RFQ Pre-Submission Conference in the subject line.

SUBMITTAL REQUIREMENTS

All submissions shall include information in the format described below. Please submit information in appropriate detail to allow adequate review and evaluation of your qualifications. The SOQ must be organized in the following order and consist of the following elements and information:

A. Development Team

- 1. Letter of Introduction Include a summary of the respondent's basic qualifications, experience, past projects of similar nature and size, and reasons for interest in this opportunity. The letter signed by a principal or authorized officer who may make legally binding commitments for the entity.
- 2. Team Members Identify members of the development team and provide a brief description of each team members including the following:
 - Principals involved in the project
 - Résumés of key team members
 - Describe team members proposed role and relevant experience with projects of similar nature and size
 - Team members' experience in and familiarity with development in Santa Ana
 - An organizational chart of the firm(s)
 - The name of the person authorized to negotiate on behalf of the developer
 - Identify the lead contact for the team
 - The developer should indicate past experience in working with his team

B. Development Team Qualifications

Successful development of the site will require a team of professionals that demonstrates the following qualifications:

- Demonstrated relevant development experience in high-quality construction and management of mixed-use developments consisting of a variety of uses which collectively include hotels, office, residential, dining, pedestrian-oriented ground floor retail, and restaurant uses.
- 2. Demonstrated experience with one or more development projects previously completed or under construction of at least \$50 million in value.
- 3. Development experience with development of public and private parking, as well as innovative parking solutions.
- 4. Inclusion of strong and creative architects on the team who have demonstrated innovative approaches to mixed-use, urban infill development.
- 5. Experience and ability to assemble a team with the appropriate specialties for construction, market analysis, tenant recruitment, and marketing.
- 6. Demonstrated ability to secure funding for complex, mixed-use development.
- 7. Excellent references regarding development experience.
- 8. Demonstrated record of success in implementing sustainable development and building practices.
- 9. Demonstrated success with public-private partnerships of a similar scale.
- 10. Demonstrated commitment to community participation and experience working with community groups.

C. Experience and References

Provide relevant development experience, particularly in developing mixed-use developments with public agencies. Each comparable development should detail the following information listed below. Provide information on at least three projects and no more than five. Please utilize the Project Summary Form (Exhibit B) for each project.

- 1. Location and name of project.
- 2. Total development scope and size (including residential uses, commercial component uses, and infrastructure improvements, if applicable).
- 3. Development schedule including explicit identification of time allotted for public processes and entitlements.

- 4. Land acquisition cost and project construction costs.
- 5. The amounts of debt and equity funds used to finance the project. Please provide contact information for the lender and equity providers for the project.
- Any local, state and/or federal funding sources used to fund project costs.
 Please provide contact information for a representative of each assistance source.
- 7. An overview of the investment return thresholds that were established during the predevelopment process and the returns that were actually achieved, including an identification of the point in time that the project achieved a breakeven cash flow.
- 8. Description of the roles played by the development entity and unique challenges of the development.
- Involvement of public agencies, their specific roles and contact information for a representative of the jurisdiction or agency in which the project was constructed.
- 10. Description of community outreach and participation process.

D. Proposed Project Description

The City does not expect a final development or design solution as a response to the RFQ. At a minimum, the response should include a brief narrative description of the preliminary development concept for the site and description of land use mixes, how your team approaches development of this type, including public/private working relationships, public outreach, integrated public private land uses, design process, and other elements you feel would be relevant. Additional supportive documents and illustrative concepts that help to communicate the team's vision are welcome, but not required.

E. Financial Capacity

For confidentiality purposes, please send any financial information your team would like to remain confidential under a separate cover (Below see **Submission Procedures**).

Provide evidence of sufficient financial strength to undertake and successfully complete a project of this scale:

- 1. Provide evidence of sufficient financial strength to undertake and successfully complete a project of this scale including. The desired evidence is recent financial statements for the company with an accompanying letter from a certified public account verifying that the financial statements were prepared in accordance with Generally Accepted Accounting Principles. The City, at its sole discretion, may consider alternative evidence of sufficient capacity to undertake a development of the proposed scope. Any alternative evidence must be approved by the City prior to the submission of a response to the RFQ.
- 2. A statement identifying the debt/equity and financial return threshold anticipated by the project. Please note, this information will be kept confidential.
- 3. Identification of any projects/financing that the team collectivity or individually has defaulted on.

The Financial capacity information should be submitted directly to the City Attorney. To the extent legally possible this information will be kept confidential.

F. Conceptual Financing Approach

Provide a description of how your team typically structures financing for projects of this type.

G. Development Schedule

Include a conceptual development schedule which includes key dates for actions such as preparation of the site development plan and accompanying documentation, community outreach, Disposition and Development Agreement negotiation period, entitlements, financing, and start and completion of construction.

SUBMISSION PROCEDURES

In order to be considered responsive to this RFQ, developer-design teams shall submit six (6) copies of the following information in bound document form and an electronic version (in Word Document or PDF) of the entire response on CD to the following:

Ms. Sandra D. Gottlieb Assistant Director Community Development Agency 20 Civic Center Plaza, M-25 Sixth Floor Santa Ana, CA 92701 Please send any proprietary financial information you wish to remain **confidential** under separate cover to:

Ms. Lisa Storck Assistant City Attorney 20 Civic Center Plaza, M-29 Seventh Floor Santa Ana, CA 92701

Faxed submittals WILL NOT be accepted. Components of the RFQ response package received after the date and time specified in this RFQ will be rejected by the City as non-responsive.

Questions regarding this RFQ or the submission requirements should be submitted in writing by regular mail, e-mail or fax to:

Ms. Gabriela P. Lomeli Redevelopment Project Manager I 20 Civic Center Plaza, M-25 Santa Ana, CA 92701 Fax: (714) 647-6549

E-mail: RFQDowntownDevelopment@santa-ana.org

SELECTION PROCESS

The City will create a selection committee, which will review and analyze responses, contact references, and complete interviews as necessary. The Selection Criteria identified in the following section of this RFQ will be used to determine which respondents will be invited to participate in a Request for Proposals (RFP). Following City Council approval of a preferred Development Team through the RFP process, the parties are expected to enter into an exclusive negotiating agreement during which time a detailed development program will be developed and business terms will be negotiated.

SELECTION CRITERIA

The following criteria shall be used in analyzing all submissions and in recommending them for further consideration:

- 1. The team's qualifications and experience in successfully completing comparable developments.
- 2. The Developer's current financial capacity.

3. Demonstrated understanding of and ability to comply with the Project Objectives and Submission Requirements as stated in this RFQ.

TENTATIVE TIMELINE*

The following is a conceptual timeline for the RFQ/P process:

August 6, 2013 Issuance of RFQ (Council approves release on 8/5/13 –

action due 7/15)

August 19, 2013 Bidders Conference

September 9, 2013 Submission deadline by 4:00 p.m.

September 23-26, 2013 Anticipated interviews for top qualified developers

September – October 2013 Review of submittals staff/Committee/City Council

November 4, 2013 Issuance of the Request for Proposals (RFP) to the short

list of qualified developers

TBD Deadline for RFP submittals

TBD Developer presentations of their proposals.

TBD Review and selection of the preferred developer

TBD Start exclusive negotiation period

DISCLAIMERS

All facts and opinions stated in this RFQ are based on available information and are believed to be accurate. However, no representation or warranty is made with respect thereto.

The selected developer will be required to comply with all applicable laws, including labor laws as codified in Labor Code Section 1720.

Those submitting responses to the RFQ assume all financial costs and risks associated with the submission. No reimbursement or remuneration will be made by the City to cover the costs of any submittal, whether or not such submittal is selected or utilized.

^{*}Note: All dates subject to change.

The City reserves the right to reject any or all submittals at its sole and absolute discretion and accepts no responsibility for any financial loss by such action.

Any agreements which may be entered into between the developer(s) and the City, including, but not limited to an Exclusive Negotiation Agreement and/or Disposition and Development Agreement, are subject to approval by the City Council.

The City reserves the right to waive irregularities or informalities in any submittal in the exercise of its sole and absolute discretion.


The City of Santa Ana is an affirmative action, equal opportunity employer. It encourages minority and women owned firms to respond to this and all other solicitations.

EXHIBITS

- Exhibit A Aerial Map
- Exhibit B Project Summary Form

Exhibits

3rd Street and Broadway Parking Structure – 201 West Third Street



Ex1914142/6

Project Summary Form
To be completed for each comparable project cited in the proposal as relevant experience

ame of Responding Company			Date
Project Name:			
Location			
Development dates (construction start)		First manage	
Project Description			N. C.
Number of phases/ description of uses in ea	ch phase		
What was the proposer's role in project?			
Did the development team include other me			
lf so, name		Role	
Describe unique challenges of the Develope		niformation separately as needed.)	
Total Development Scope and Sizes:			
Site Area		Tailt 1	. (-0.05
Retail (sq. ft.)			e (sf. fl.)
Office (sq. ft.)	····		
Rostaurant (sq. fl.)			
Hotel (# of rooms/franchise)	· · · · · · · · · · · · · · · · · · ·		
Arts/ Cultural uses (describe)			Tribert des
Entertainment uses (describe)	· · · · · · · · · · · · · · · · · · ·		
Ancher tenents (retail, office, etc): (list)			
Other land uses (describe)			
Parking (# of Spaces/Type of Structure)			
Infrastructure improvements (describe)			
	ietalled information separ Land Writedown Fee Waiver Special Bulifements	ately as needed.) Grau Tax Waiver	Loan Expedited Processing
Involvement of Public Agencies and their Sp	•		
Describe community outreach and participat	ion processes:		
Estimate fine alkited to public processes and			
Funding and Costs: (Please attach deta			
Land acquisition cost	Project constr		
Amount of Debt Financing	Equity Contrib	oution	
Local, State, and/or Federal funding sources			
Local, State, and/or Federal funding sources Threshold Return on Total Investment Attach information on any local, state and/or	Actual Return	on Total Investment	

Name of original owner	o	riginal ownership percentage of re	sponde <u>nt</u>
Current owner (if different)	C	arrent ownership percentage of re	s ponde <u>nt</u>
References:	,		
Private Parties	Name	Thic	Phone
Property Management			
Construction lender			***************************************
Permanent lender			
Local/State/Federal funding source			
Other			
Other			
Other	,		
Other			
Other			
Public Sector Partners			
Function or relationship	Name	Tátlo	Phone

	Downtown Development	
P 15.10	Entity	Contact
1	1 PACIFIC CAPITAL	Sam Nam
2	A/E Consultants Information Network	April Hawkins
3	ABCO Realty & Investments	Abdul Mozayeni
4	Abode Communities	Robin Hughes, President & CEO
5	Affirmed Housing	Jeff Edgren
6	Affirmed Housing Group	Yvonne DeCarlo
11 con 11 month and		
	Affordable Housing Development Corp	Austin Herzog
8	Alison Morales	· · · · · · · · · · · · · · · · · · ·
9	AMCAL Housing	Mark Ruff, Acquisition Director
	Amcal Multi-Housing Inc.	Mario Turner
11	American Communities	Mark Walther
	Anchor Point Development	Miguel Vasquez
13	ANR Industries, Inc.	Agustin Rodriguez
14	Archstone	Jeff Sofferman, Sr. VP
15	Armstrong-Butcher Properies LLC	Gregory L. Butcher
16	Barry A. Cottle, Real Estate Dev. & Inv.	Barry Cottle
17	Beazer Homes USA Inc.	Jerry Gates
and the same of the	Bill Burk	Bill Burk
19	Bisno Development Co.	Robert Bisno
20	Bonanni Development	Ed Bonanni
21	Bosa Development	Eric Martin
·		and the control of th
22	Brandywine Development Corp.	James Barisic
23	BRIDGE HOUSING	Philip B. Williams
24	Bridge Urban Infill Land Development	Lydia Tan
25	Brookfield Homes - Southland Business Group	Nicole Burdette, Land Acquisition Manager
26	Bryson, LLC	Brent Neben
27	C & C Development	Barry Cottle, Principal
28	California Pacific Homes Inc.	Cary Bren
29	California Property Specialists, Inc	Cindy Gomez
30	Capital Pacific Holdings Inc.	Hadi Makarechian
31	Caribou Industries	Mike Harrah
32	Centex Homes	Richard Douglass
46 4	Champion Development	Ronald Stockdale
	Chapman University	Tom Wilson
	Chelsea Investment Corporation	James J. Schmid
36	Chris Taylor	
		Chris Taylor
	Christopher Homes Inc.	Christopher Gibbs
38	Church of Scientology	Donald Krotee, AIA
39	CIM Group	Shaul Kuba
40	Citation Homes	Scott Allen
41		Mark Buckland
42	CIVIC CENTER BARRIO HOUSING CORP	Helen Brown
43	Coldwell Banker Real Estate	Winston Covington
44	Collins Commercial	Rudy Licerio
45	Contractors General Services, Inc.	Dan Kalili
46	County of Orange OC Archives	Jean O. Pasco
47	Creative Housing Associates	Michael Dieden, Principal
48	CWI Dovolopment	Kevin Weeda
49	D.R. Horton Inc.	Steve Firzpatrick
50	DEVELOPMENT COMMUNITY PARTNERSHIP	Seimone Jurjis
51	Development, Planning & Financial Group	John Foreman
52	Downtown Inc.	the state of the s
53	Downtown Restaurant Association	Ryan Chase Jeff Hall
15 1		· · · · · · · · · · · · · · · · · · ·
54	Dynamic Builders, Inc.	Ken Jackson
55	Fairfield Residential LLC	Deborah Ruane
56	Far West Industries	Albert Lissoy

	Downtown Development	Interest List
	Entity	Contact
57	FBA Engineering	Angela Belew
	Ferrini Corporation	Jonathan Ferrini
59	Fieldstone Communities Inc.	David Greminger, President
	Fiesta Marketplace Partners Ltd.	Irv Chase/Ryan Chase
	Fiesta Riviera Ent.	Norman Shanahan
	Gangi Development	Frank Gangi
	GDC	Jack M. Dangelo
	Gensler Architecture, Design & Planning	Darla Callahan
	Gilmore Associates	Tom Gilmore
	GKK Corp.	Praful Kulkami
	Grand Central Art Center	John Spiak
	Greubel Company	Jerry Greubel
	Greystone Homes, Inc.	Ana Woods
	GRIFFIN INDUSTRIES	John Terando
S was mare		24. (A.) (A
	Griffin Realty Corp.	Roger Torriero
72	Habitat for Humanity of Orange County	Mark Korando
A	Haunted History Walking Tours	Ernie Alonzo
74	Hawkeye Development Corp	Eric Johnston
75	Hearthside Homes Inc.	Raymond Pacini
76	Helping Families Today	Stacey Araceli
77	Henry Nicholas Foundation / Broadcom	Bob Magnuson/Tony Guanci
78	Heritage Community Housing, Inc.	Cesar Delgado
79	Heritage Housing Partners	Charles Loveman
80	Highridge Costa Housing Partners	Tara Barauskas
81	Homeless Christian Fellowship of Santa Ana	Armando Felix Cardenas
82	HQT Homes	Donovan Huennekens
83	IHP Capital Partners	Greg Fink
84	Integral Communities	Douglas Stowell
85	Iranica Institute	Kamron Jabbari
86	Irvine Housing Opportunities	Patricia Whitaker
87	J.F. Shea Co.	Bob Yoder
The second second	Jamboree Housing With Heart Inc.	Laura Archuleta, President
	Jason's Catering	Jason Kordes
	John Laing Homes	
	K. Hovnanian Companies of California Inc.	Nicholas Pappas
	KB Homes Coastal Inc.	Judy Woolen
93	KDE Communities LLC	Mark E Hyatt, Principal, Managing Member
94	Kollor CMS Inc	Bill Marsh
95	Voida Cohenna	Voudo Cobrara
96		Kaz Ishimoto
***	og till som at till state og til som at till som a	and the second s
97	LDA	Daniel Singh/Phil Reyes
98	Lennar Homes California Inc.	Jonathan Jaffe
99	Lincoln Property Company Los Angeles Community Design Center	David Pinto
100	Los Angeles Community Design Center	Lisa Luboff
101	Los Angeles Housing Partnership, Inc.	Hugh Martinez
102	Magis Realty	Brian Hendricks
103	Marcus & Millichap Real Estate	Sean Mills
104	Mayans Development	Stephen Romero
	MBK Homes Ltd.	Timothy Kane
	McCormack Baron Salazar	Tony M. Salazar
	Mercy House	Lawrence G. Haynes, Jr.
108	Meta Housing Corp	Sean Clark
	Mike Rovner Construction	Sterling Lund
110	Mod Habitat	Mike Embry
111	Mogavero Notestine Associates	Russell Rocker
112	MVF & Partners	Ernie Vasquez/Fernando Niebla
		and the second of the second o

	Downtown Development	
	Entity	Contact
113	National Community Renaissance	John Seymour
	Neighborhood Housing Services	Glenn Hayes
	NRI, Inc.	Robert E. Hardwick
116	OC Youth Commission	Mike Hoover/Rosie Avila
	O'NEAL DEVELOPMENT	Andre O'Neal Sr.
The second research and the second	Opus West Corp.	Paul Marshall
	Orange County Community Housing Corporation	Allen P. Baldwin
		CONTRACTOR OF THE CONTRACTOR O
	Orange County High School of the Arts	Ralph Opacic
	Orange County Hispanic Chamber of Commerce	Reuben Franco
	Orange Housing Development Corporation	Eunice Bobert, Chief Executive Officer
111 S. S. L. TRANSPORTER	PALM DESERT DEVELOPMENT COMPANY	Corrlyn McGivern
	Pardee Homes	i. Tarangan mengan menganggan persamban palanggan padan padan padan malah salah bahar pada pada pada pada pada ma
	Paul Hill	er and a superior of the super
126	PAYNE DEVELOPMENT, LLC	Ned Heiman
127	PMC - Internal Service Provider	Ashley Grey
128	Portrait Homes, Inc	Avi Shah
129	Pulte Home Corp.	Igor Noriega
	Quest Home Preservation	Kevin Merrett
P	Rainbow Building & Development	Ray Fernandez
	RC Hobbs Company	Roger C. Hobbs
	Real Estate Development	James R. Griset
	Real Estate Development Rentals & Investment	Bryan Klawitter
	Real Property Finance & Dev. Company	Gregory Bright
	Regent Properties	Bill Korek
	Regis Homes	Bill Albert
	Related Companies of CA	Bill Witte
	Rennaissance Community Fund	Larry Kosmont
	ReyLenn Properties LLC	David Todd
W. W	Richmond American Homes	Liesel Cooper
142	Rider Levett Bucknall Ltd	Andrew Field
143	RRM Design Group	Annie Wesseis, Proposal Coordinator
144	RSI MCFADDEN, LLC	Ron Simon
145	RTC Mortgage Corp.	Ana Maria Silberman
	SA Historical Preservation Society	Ben Grabiel
	Santa Ana Business Council	Sara Escalante
	SEALI DEVELOPMENT	Alex Barroso
****	Serrano Development Group, Inc.	Marcus Long or Jason Tolleson
	Siertina Development, LLC	J. Fernando Niebla
	Simpson Housing Solutions, LLC	Pete Harispuru
	Singleton Urguhart LLP	Mark Stacey
	South Santa Ana Merchants Association	Sharon Barlow
	Southland Companies	Michael Keele
	Squier Properties	Gary Squier
	St. Joseph's	Chris Leo
	Standard Pacific Corp.	Kenneth Campbell III
* ***	Standard Pacific Corp.	Kenneth Campbell III
	Steve Brahs	
	Stockstill Communities	Mike Stockstill
161	Stratus Development	David S. Wood, Principal
162	Taller San Jose	Shawna E. Smith
163	Taylor Morrison Inc.	Mike Forsum
	Telacu	Alex Hernandez
	Terravest Inc.	Tim Mulrenan
	The Betty Hill Historical Foundation	Sheila Warner
167	The Black Chamber of Commerce	Bobby McDonald
168		Virginia Mosqueda
. 55	The second secon	The grind intoduced

Contact
David Elliot
Mike Alpert, President/CEO
Darren Berberian
Stephen Olson
Darrell Stamps MPA - Managing Partner
Bill Witte
Tam Nguyen
Timothy Hogan
Mike Garcia
Jim Boyd
Dan Akins
James E. Thompson
John Bigley
John Kaliski
David DiRienzo
David DiRienzo / Kai Hansen
R. Matthew Shannon
Deane Tate
Gil Marrero
Garrett Calacci
Scott Gayner
William Lyon
William Burk
Eric Heffner
Todd Cunningham
Michael Batiato
Walter Cha